
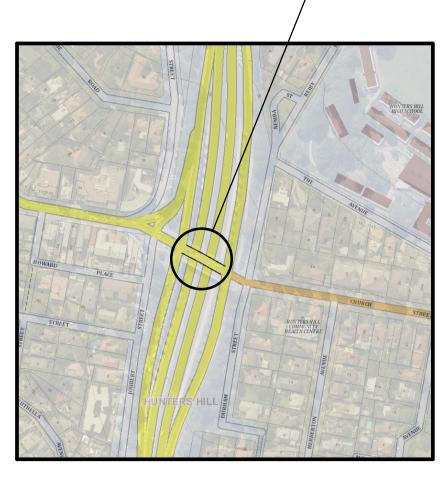


DIGITAL SIGNAGE PLAN

SCALE 1: 100



PROPOSED DIGITAL ADVERTISING SIGNAGE — WORKS



LOCALITY PLAN
NOT TO SCALE

NOTES

- 1. SCALES AS SHOWN.
- 2. DIMENSIONS SHOWN ARE IN MILLIMETRES.
- 3. CLADDING TO BASE, SIDES AND TOP SHALL BE 'LOCKER GROUP PERFORATED MESH R02411' 2.0mm ALUMINIUM SHEET, OR APPROVED EQUIVALENT. POWDER COATED PAINT COLOUR 'MONUMENT'.
- 4. A FALL ARREST SYSTEM (STEEL WIRE ROPE CABLES) SHALL BE FITTED, CONNECTING THE ADVERTISING SIGNAGE BOX STRUCTURE TO THE BRIDGE SUPERSTRUCTURE.
- THE SIGNAGE STRUCTURE COMPLIES WITH THE REQUIREMENTS OF;
- AUSTRALIAN STANDARD AS.1170.1 SAA LOADING CODE, PART 1: DEAD AND LIVE LOADS AND LOAD COMBINATIONS.
- AUSTRALIAN STANDARD AS.1170.2 STRUCTURAL DESIGN ACTIONS, PART 2: WIND ACTIONS.

6	20/06/23	MINOR REVISIONS			
5	24/03/21	DECOMMISSIONED TELCO INFORMATION REMOVED			
4	16/03/21	PROPOSED INBOUND SIGN REMOVED			
3	16/12/19	ISSUED FOR DA APPROVAL			
2	13/12/19	SIGN SIZE AMENDED			
1	27/08/19	ISSUED FOR INFORMATION			
ISSUE	DATE	REVISION	PREP	CHECK	AUTH

ROADS AND MARITIME SERVICES OF NEW SOUTH WALES

CHURCH STREET

MUNICIPALITY OF HUNTERS HILL

ADVERTISING SIGNAGE CHURCH STREET OVERPASS HUNTERS HILL

GENERAL ARRANGEMENT - SHEET 1



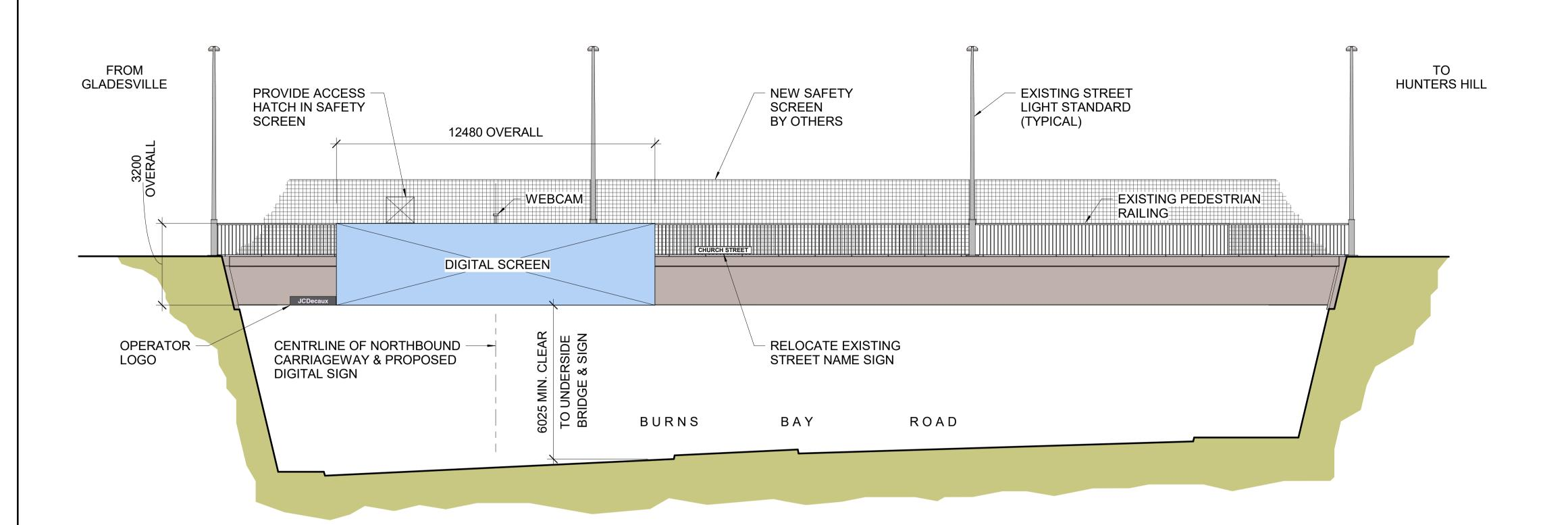


27-31 Argyle Street, Parramatta NSW 2150

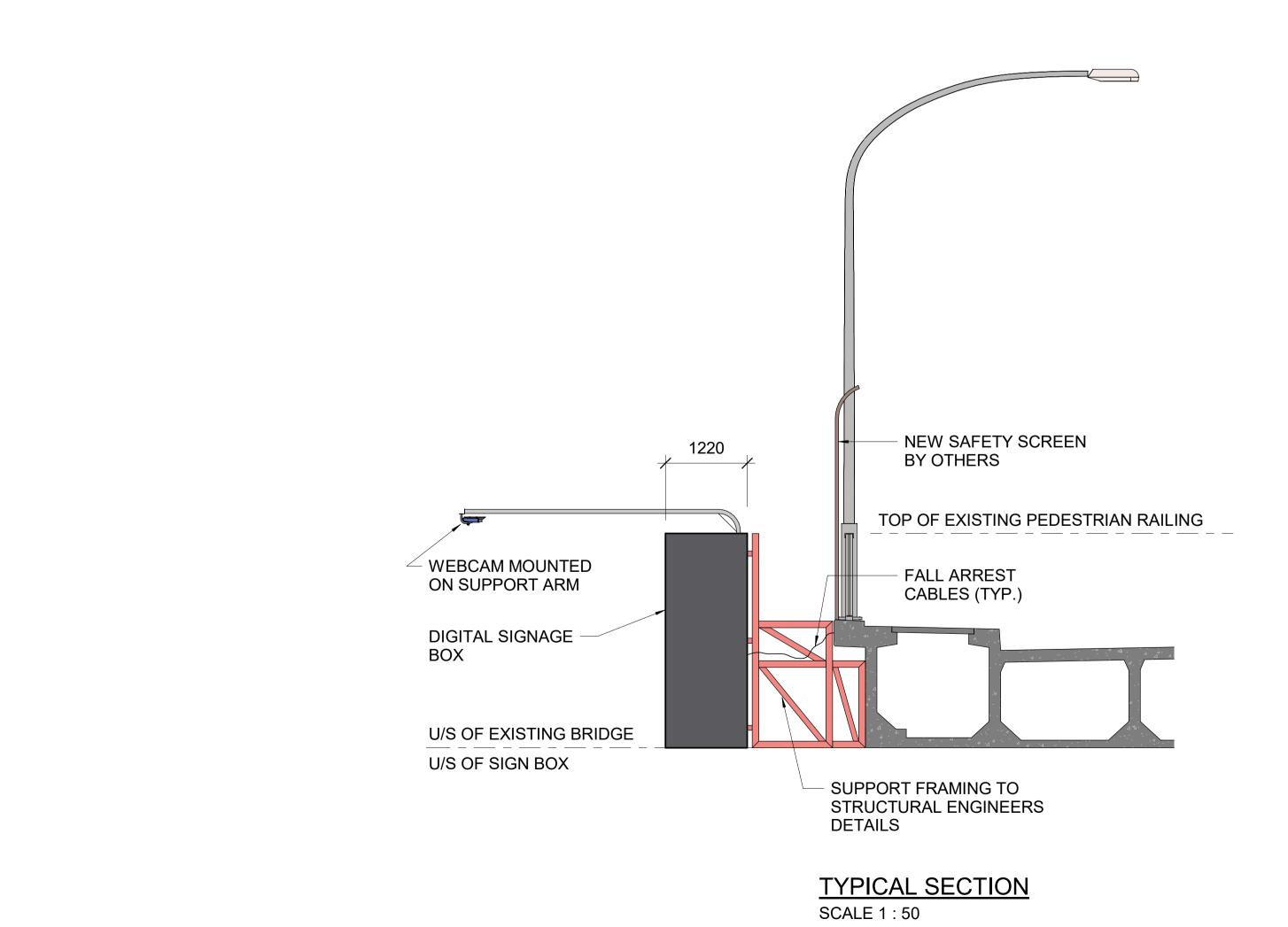
Date Plotted: 6/20/2023 8:48:29 AM

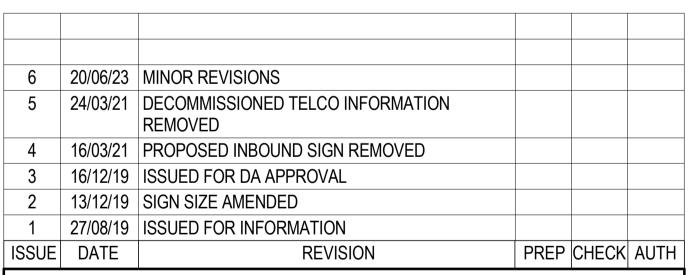
NOTES

- 1. SCALES AS SHOWN.
- 2. DIMENSIONS SHOWN ARE IN MILLIMETRES.



SOUTH ELEVATION - OUTBOUND SCALE 1:100





ROADS AND MARITIME SERVICES OF NEW SOUTH WALES

CHURCH STREET

MUNICIPALITY OF HUNTERS HILL ADVERTISING SIGNAGE

CHURCH STREET OVERPASS **HUNTERS HILL**

GENERAL ARRANGEMENT - SHEET 2





27-31 Argyle Street, Parramatta NSW 2150



Tel: +61 (0)2 8	3907 9000		27 0 1 7 1 3 1 10 0 11 0 0 1 1 1 1 1 1 1 1 1 1 1			
PREPARED	CHECKED	REGISTRATION No OF PLANS				
DESIGNJB		DS2019/000865				
DRAWING _MV		RTA BRIDGI	E NUMBER	BN2	01	
APPROVED DESIGN QA R	ISSUE STATUS:		DA APPROVAL			
		SHEET No	DA.02	ISSUE	6	